

Regional Land and Water Plan Operative May 2014

Plan Change 1: Schedule 1 and 2 wetland maps with changes to wetland boundaries – operative 22 October 2020,

including changes to the Lake Kini wetland boundaries KAGP008 a and b on Māori reserved land— operative 20 July 2021



Plan Change 1: Schedule 1 and 2 wetland maps showing changes to wetland boundaries, excluding the Lake Kini wetlands KAGP008 on Maori-owned land under appeal

Approved by resolution of the West Coast Regional Council on 13 October 2020

Allan Birchfield

Chairman

West Coast Regional Council

Stuart Challenger

Chairman

Resource Management Committee

Operative: 22 October 2020



Plan Change 1 to the Regional Land and Water Plan: Schedule 1 and 2 wetland maps showing changes to the Lake Kini wetland boundaries KAGP008a and b on Māori reserved land

Approved by resolution of the West Coast Regional Council on 13 July 2021

Alan Birchfield

Chairman

West Coast Regional Council

Stuart Challenger

Chairman

Resource Management Committee

Operative: 20 July 2021

Introduction

This document is one of two documents released by the West Coast Regional Council (the Council) as part of making Plan Change 1 to the Regional Land and Water Plan operative.

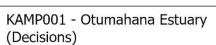
The other operative document is the Regional Land and Water Plan showing changes from Plan Change 1.

This set of maps is retained as part of the operative Land and Water Plan. The maps show the final extent of the wetland areas as per the Decisions on Plan Change 1, and the resolved Environment Court appeal on the Lake Kini wetland boundaries on Māori reserve land.

If you have any questions on the Plan Change 1 Wetland Boundaries, or wish to obtain a paper copy of this document, or one of the maps, contact Lillie Sadler on 0508 800 118 or email lsewcrc.govt.nz






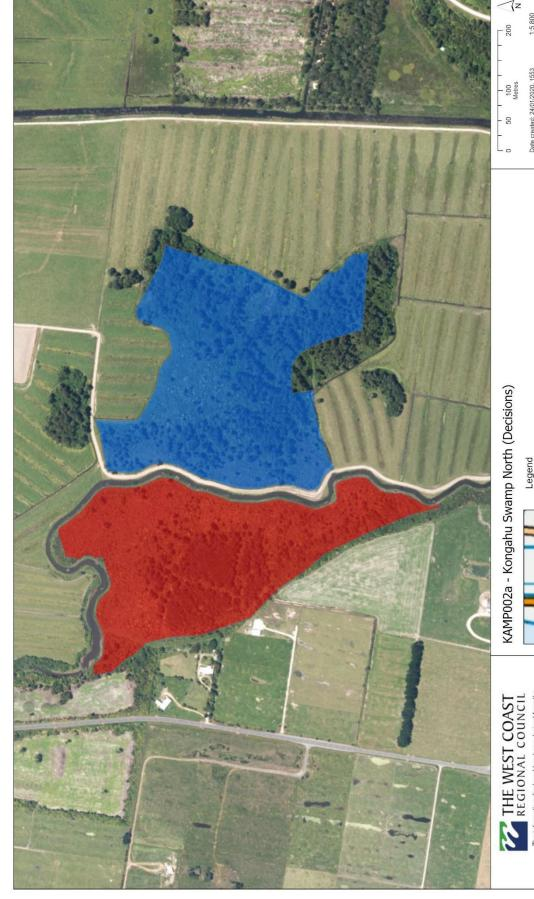




Legend Schedule 1 Schedule 2



Projection: Transverse Mercator Datum: NZGD 2000 Units: Meter



SCHEDULE
Schedule 1
Schedule 2







me-information uskylept has been treinvier for in the West Coast Regional Council's GIS database and maps. It is made available in good falth but its accuracy or completeness is not guaranteed. Positions us to the property boundaries are INDICATIVE only and must not be used for legal purposes. Caustarial information sourced from Land Information New Zealand. Council Copyright Reserved This map is not to be reproduced will boul permission of WCRC.

KAMP002b - Kongahu Swamp (Decisions)

LegendSchedule 1Schedule 2

0 80 160 320 $\underset{\text{Metres}}{\overbrace{N}}$ Date created: 08/05/2020, 1623 1:9,000

Sourced from Land Information New Zealand data. Crown copyright reserved.

Projection: Transverse Mercator Datum: NZGD 2000 Units: Meter

THE WEST COAST REGIONAL COUNCIL

The information displayed has been derived from the West Coast Regional Council's GIS database and maps. It is made available in good talk, but its accuracy or completeness is not guaranteed. Positions of or completeness are INDICATIVE only and must not be reportly boundaries are INDICATIVE only and must not be recorded to the control of the control

KAMP005 - Oparara Lagoon (Decisions)

Opirare P

Legend
Schedule 1

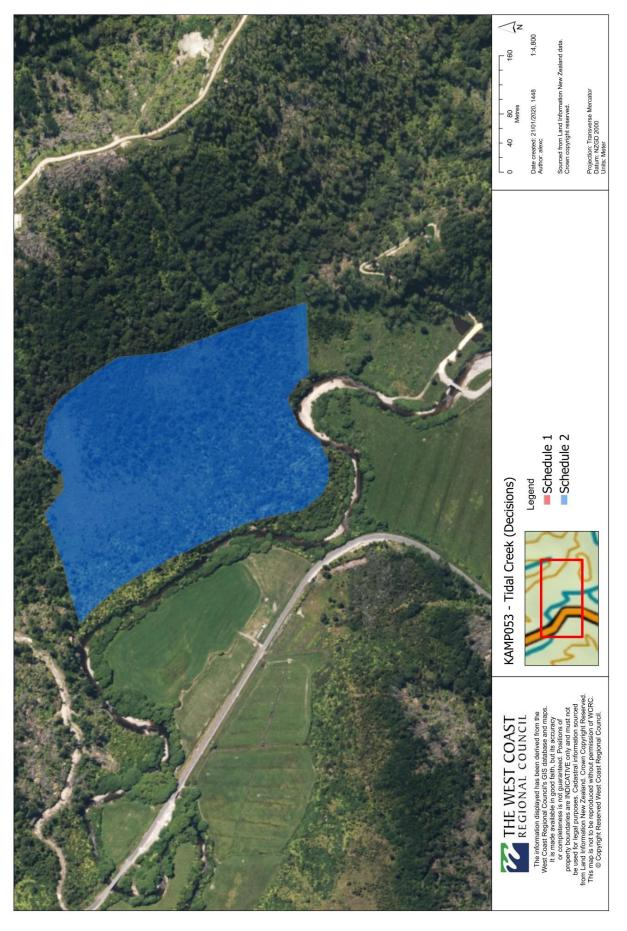
Schedule 2

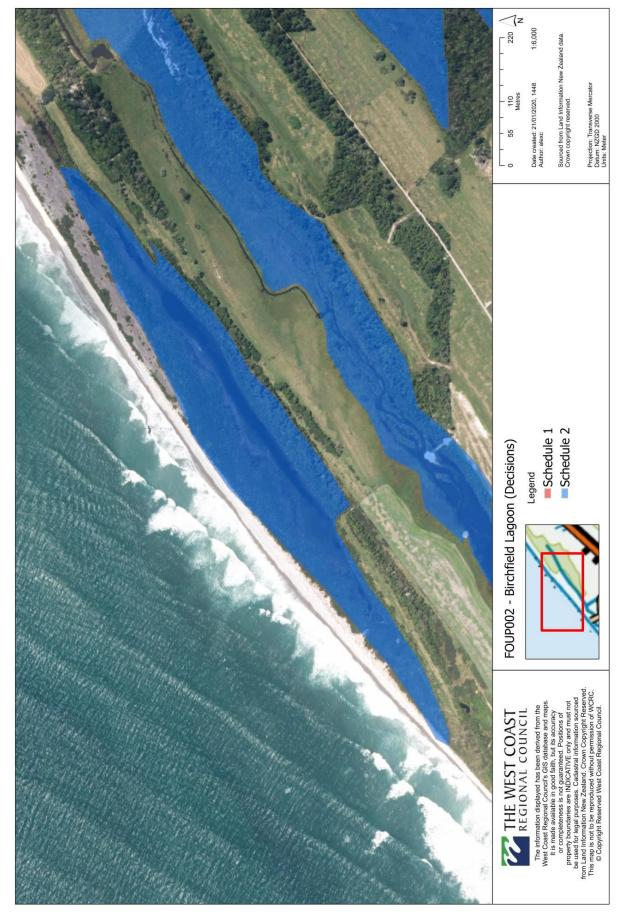
0 135 270 540
Motres

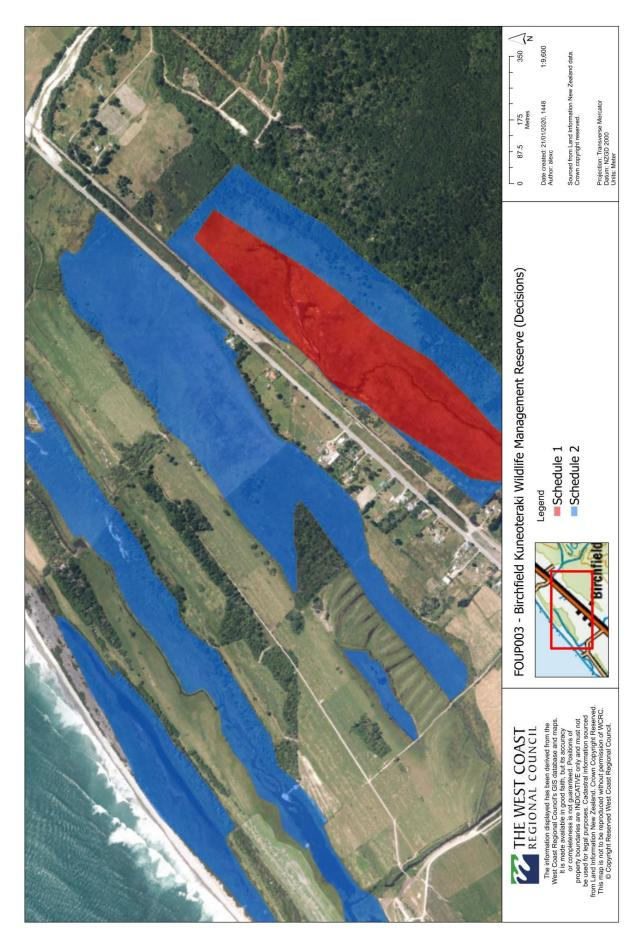
Date created: 17/02/2020, 1428 1:14,8/
Author: alexc

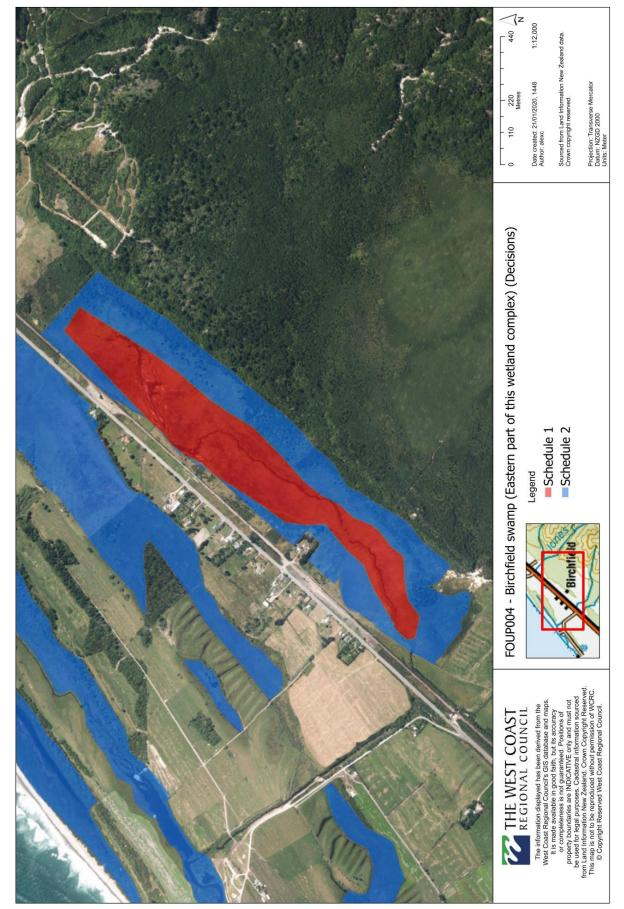
Sourced from Land Information New Zealand data.
Crown copyright reserved.

Projection: Transverse Mercator Datum: NZGD 2000 Units: Meter

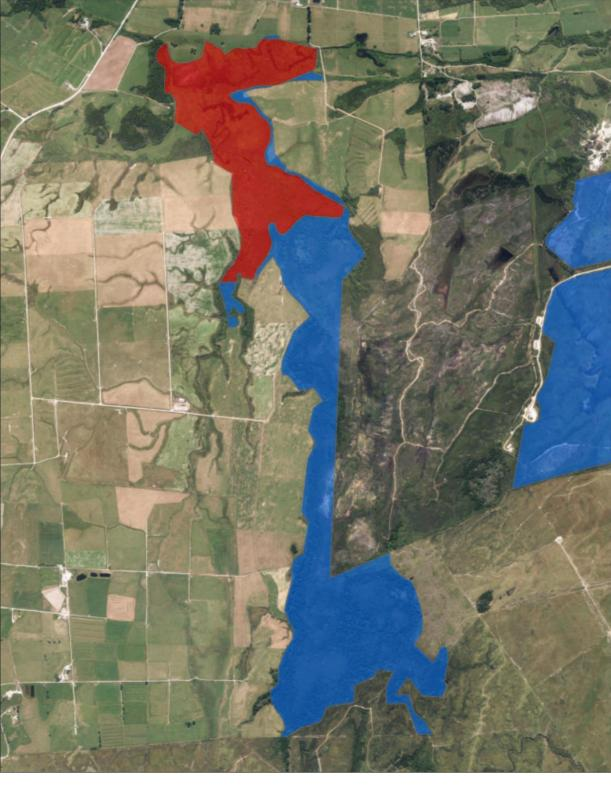














The Information displayed has been derived from the West Coast Regional Council's GlS distabase and maps. It is made available in good faith, but its accuracy or completeness is not guaranteed. Positions of property boundaries are INDICATIVE only and must not be used for legal purposes. Cadastral information sourced be used for legal purposes. Cadastral information sourced from Land Information New Zesland. Crown Copyright Reserved.

FOUP005 - Gillows Pakihi (Decisions)



LegendSchedule 1Schedule 2

0 135 270 540 N

Metres 540 N

Date created: 17/02/2020, 1428 1:15,000

Author: alexc

Sourced from Land Information New Zealand data.

Crown copyright reserved.

Projection: Transverse Mercator Datum: NZGD 2000

Units: Meter




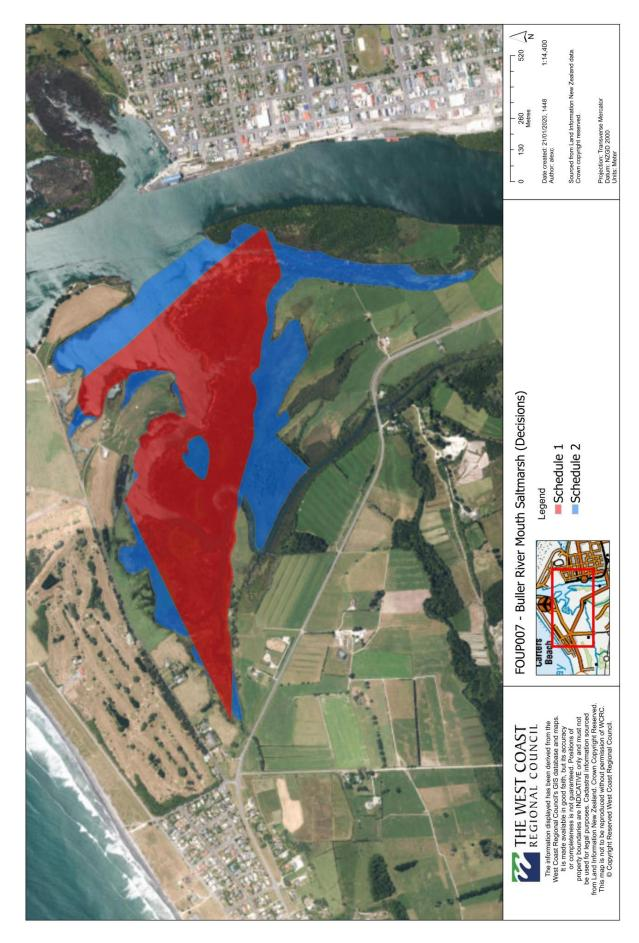
The information displayed has been derived from the West Coast Regional Council's GIS database and maps. It is made available in good faith, but its accuracy or completeness in ord guaranteed, Postions of property boundaries are INDICATIVE only and must not be used for legal purposes. Cadastral information sourced from Land Information New Zealand. Crown Copyright Reserved. This map is not be reproduced without permission of WCRC. © Copyright Reserved West Coast Regional Council.

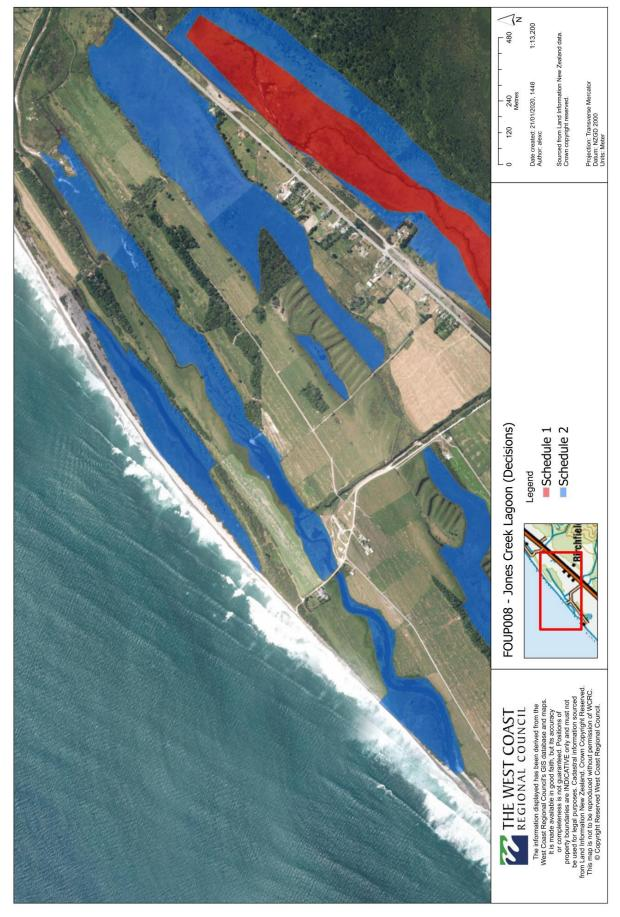
FOUP006 - Bradshaws Lagoon (Decisions)




Legend
Schedule 1
Schedule 2

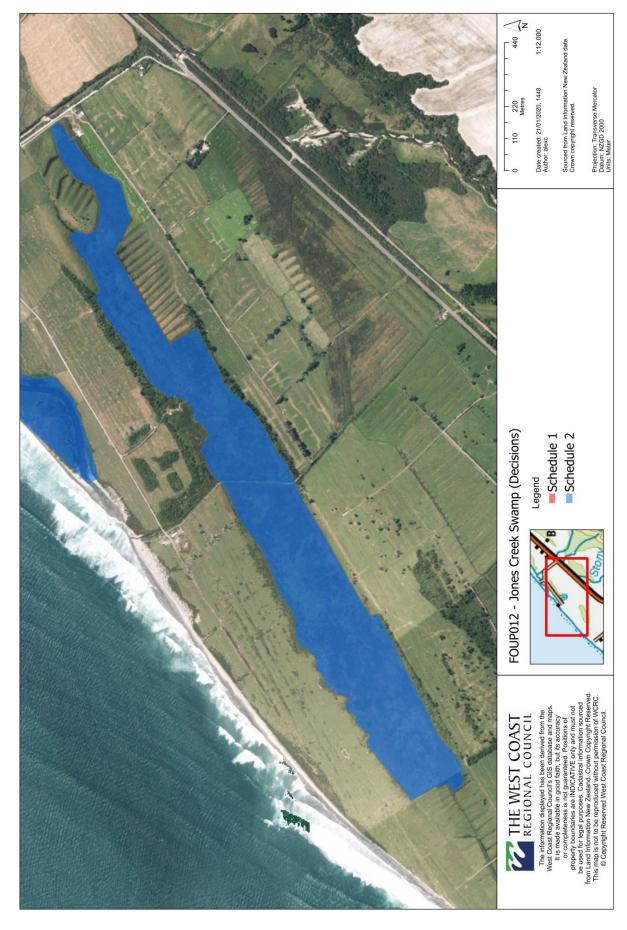


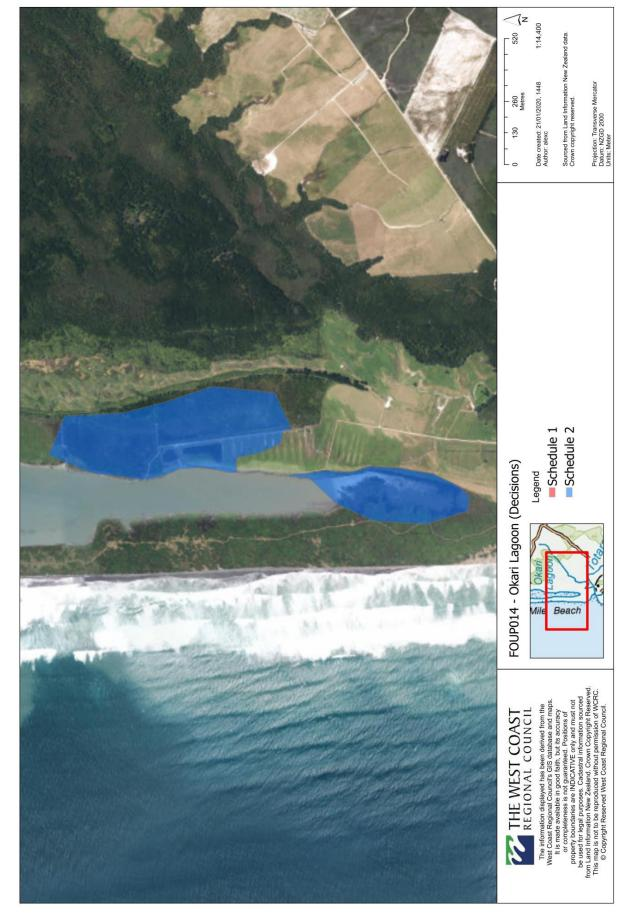


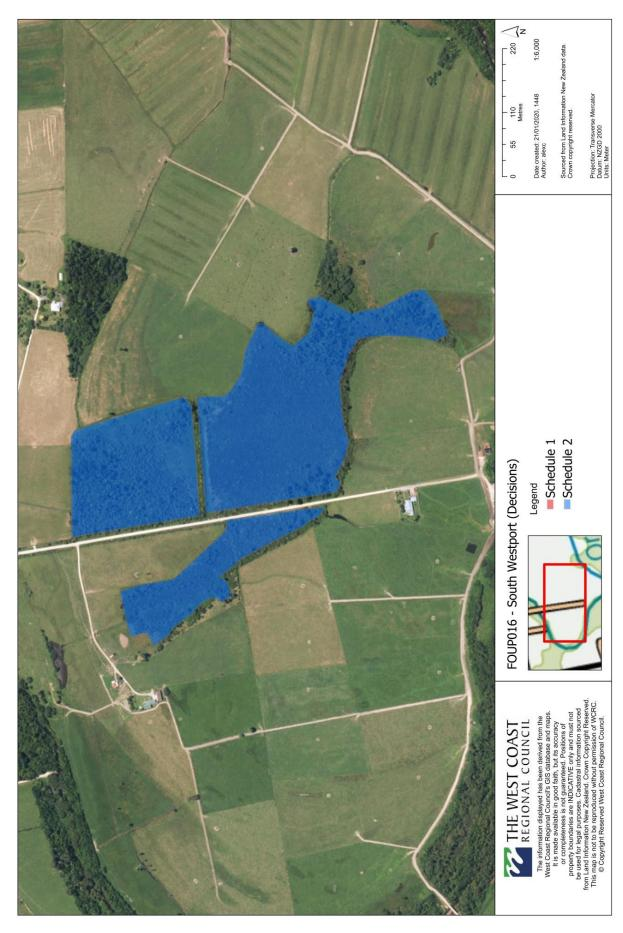


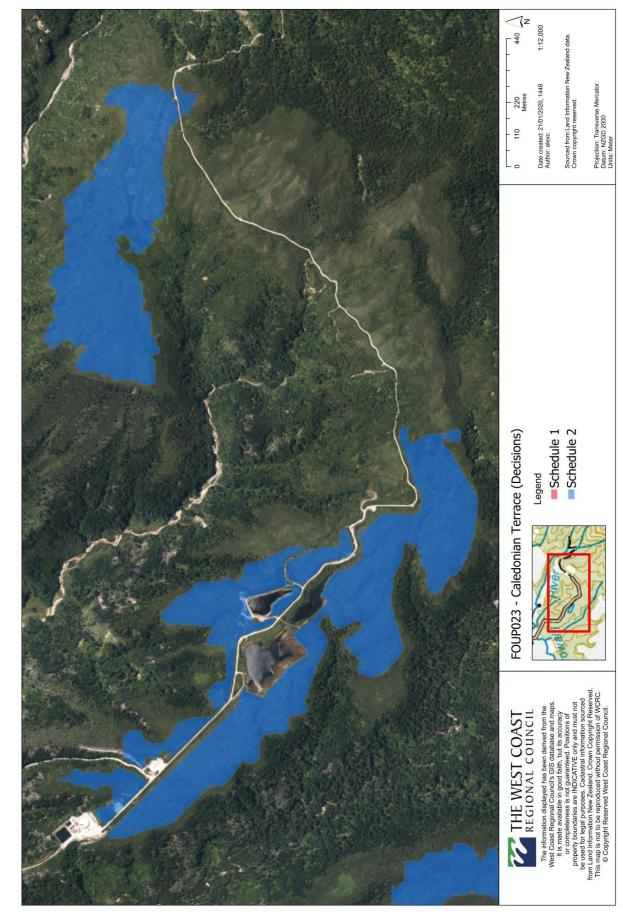


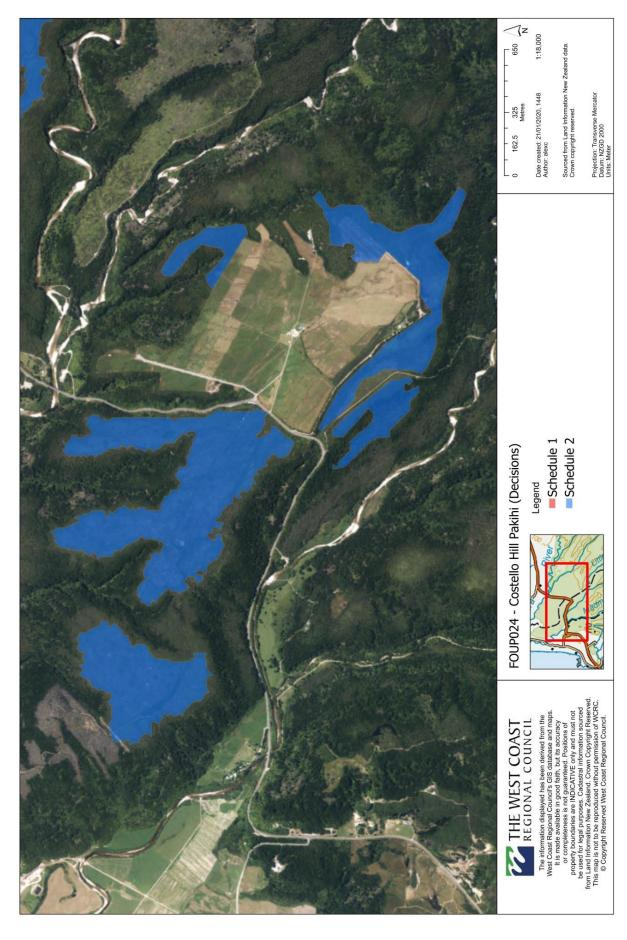


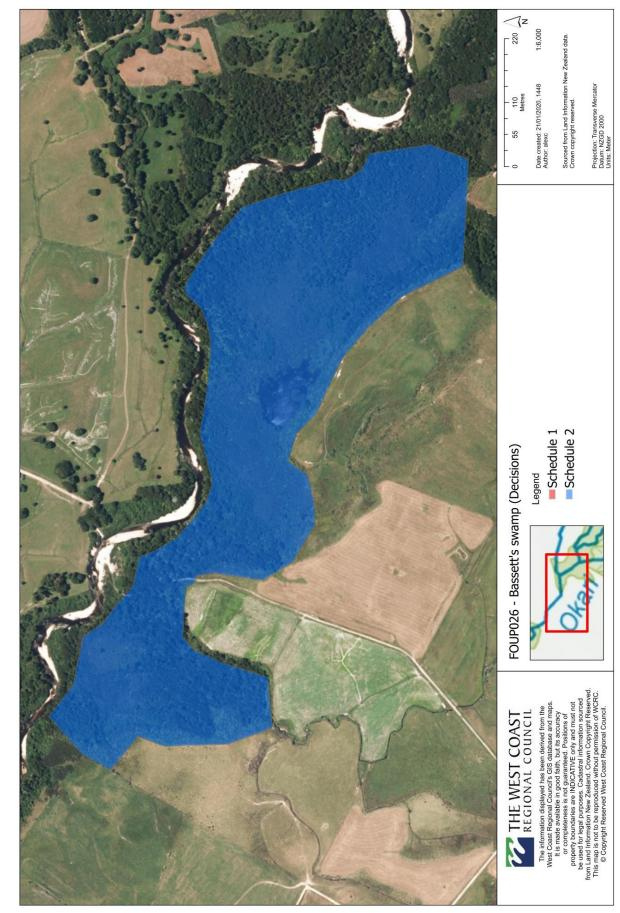















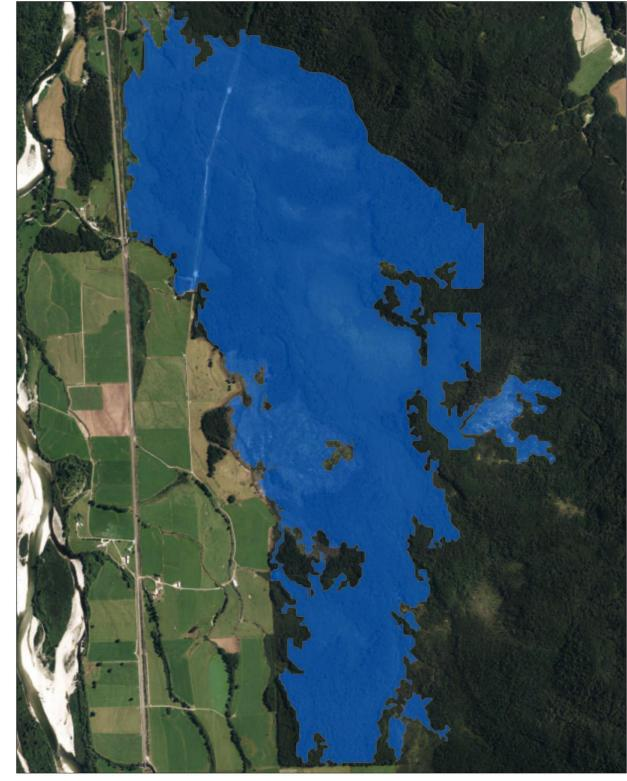














The information displayed has been derived from the West Coast Regional Council's GIS database and maps, It is made available in good falth, but its accuracy or completeness is not guaranteed. Positions of property boundaries are INDICATIVE only and must not be used for legal purposes. Cadastral information sourced orn Land Information New Zealand. Crown Copyright Reserved This on Copyright Reserved West Coast Regional Council.

REEP057 - Johnnie Walker Creek Pakihi (Decisions)



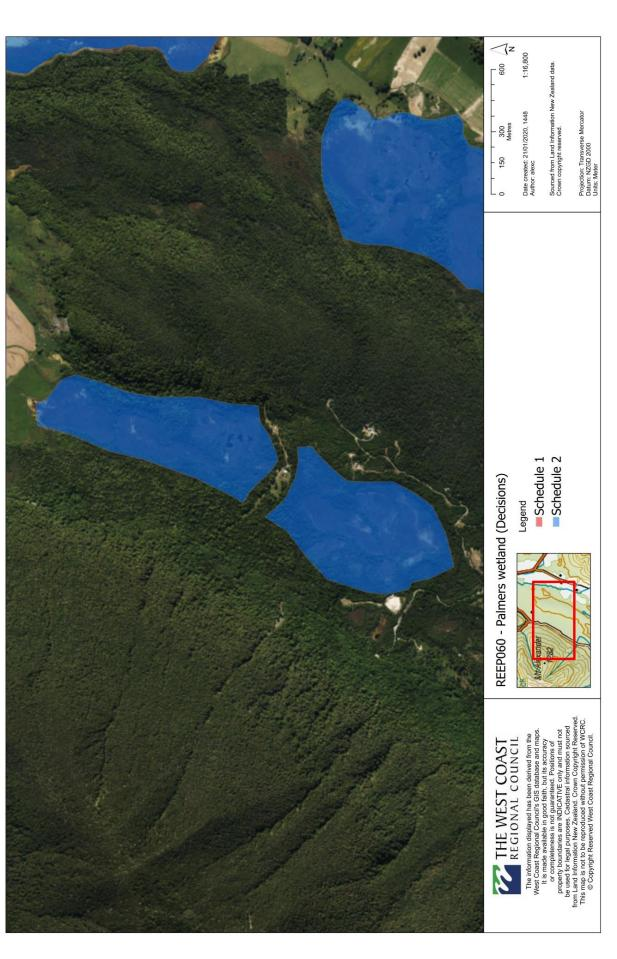
Legend
Schedule 1
Schedule 2

0 160 320 640 N

Date created: 17/02/2020, 1428 1:17,500

Author: alexc

Sourced from Land Information New Zealand data.
Crown copyright reserved.







The information displayed has been derived from the West Coast Regional Council's GIS database and maps. It is made available in good falth, but its accuracy or completeness is not guaranteed. Positions of property boundaries are INDICATIVE only and must not be used for legal purposes. Cadastral information sourced ont Land Information New Zealand. Crown Copyright Reserved. This map is not to be reproduced without permission of WCRC. © Copyright Reserved West Coast Regional Council.

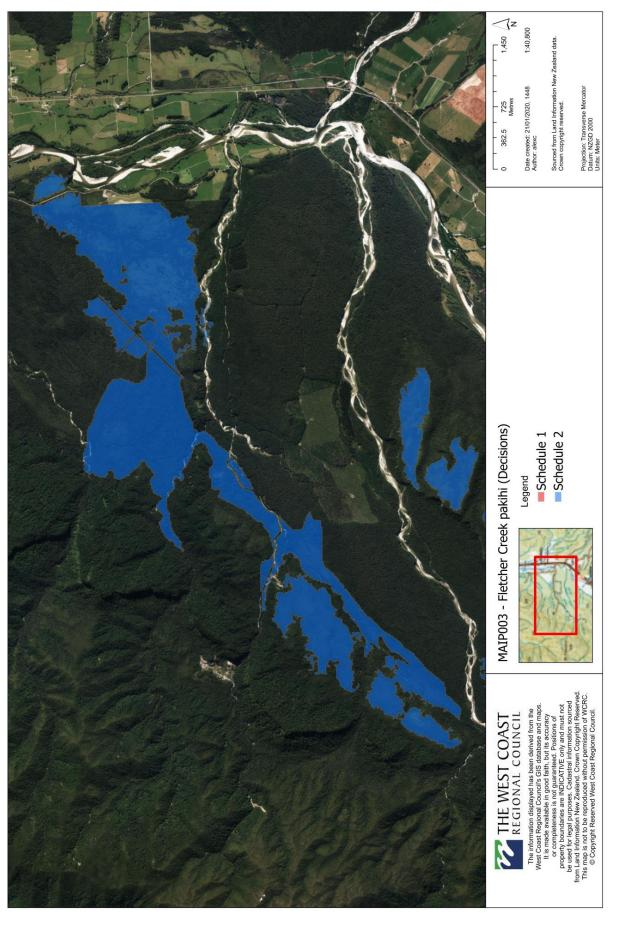
PUNP001 - Barrytown Flats, Maher Swamp (Decisions)

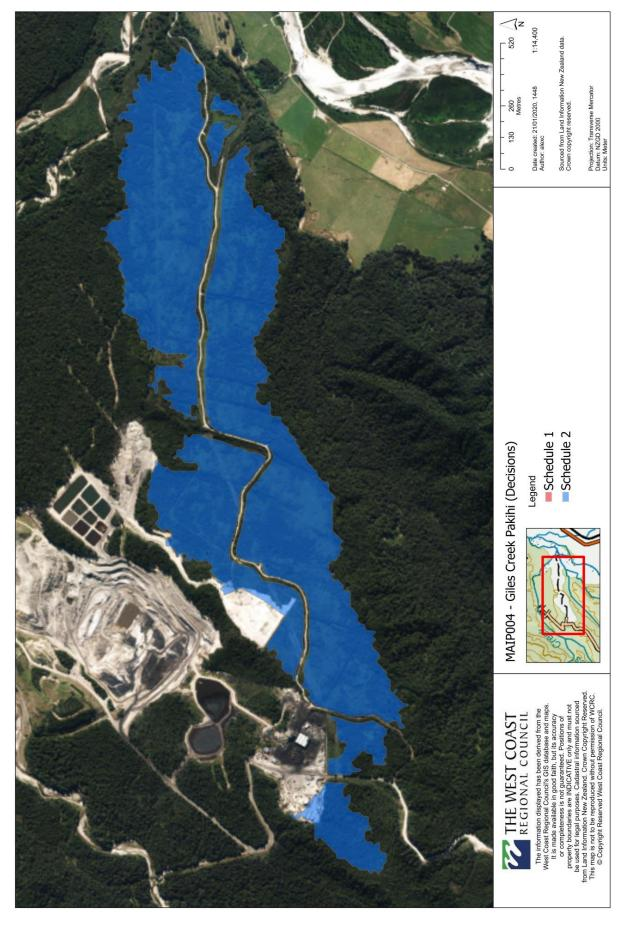



Schedule 1
Schedule 2

0 105 210 420 A N
Date created: 17/02/2020, 1428 1:11,500
Author: alexc
Sourced from Land Information New Zealand data.

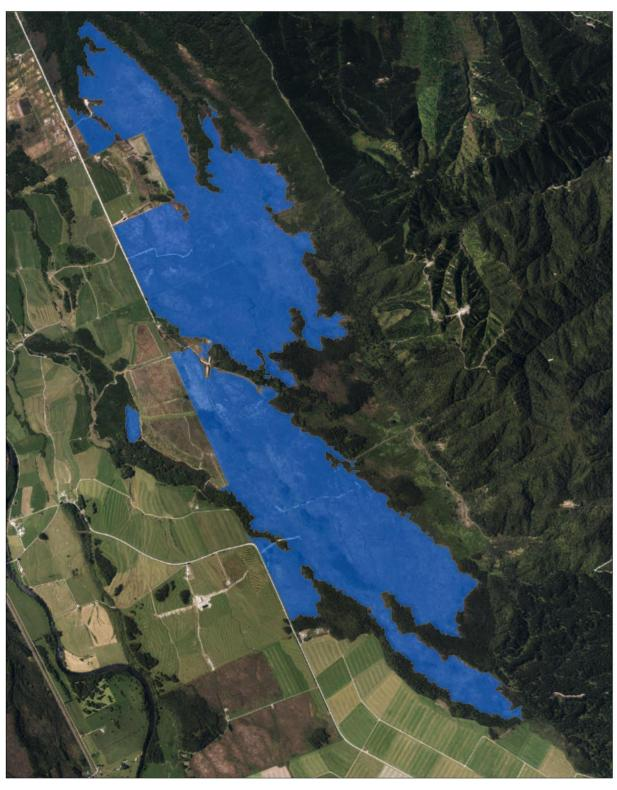
Projection: Transverse Mercator Datum: NZGD 2000 Units: Meter

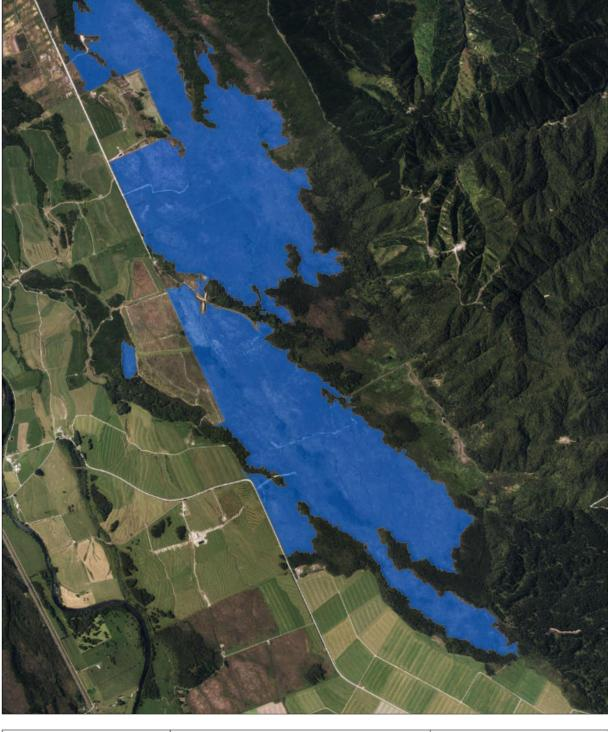












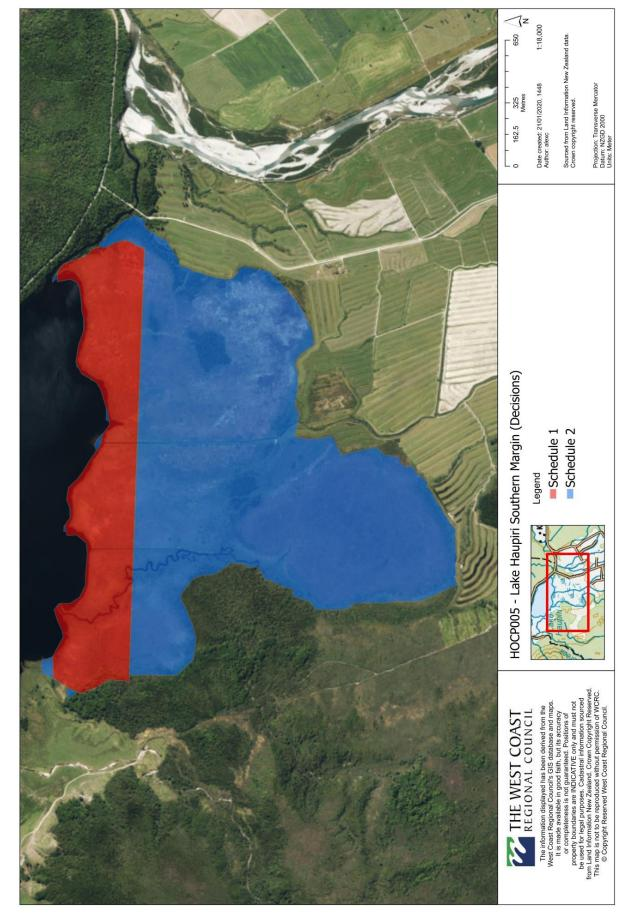


HOCP004 - Candlelight Pakihi (Decisions)

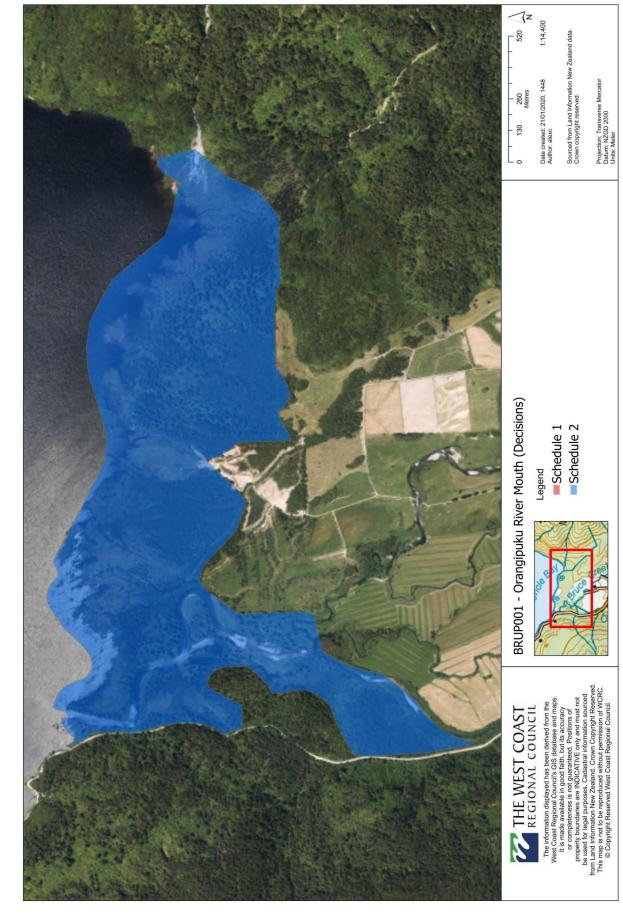


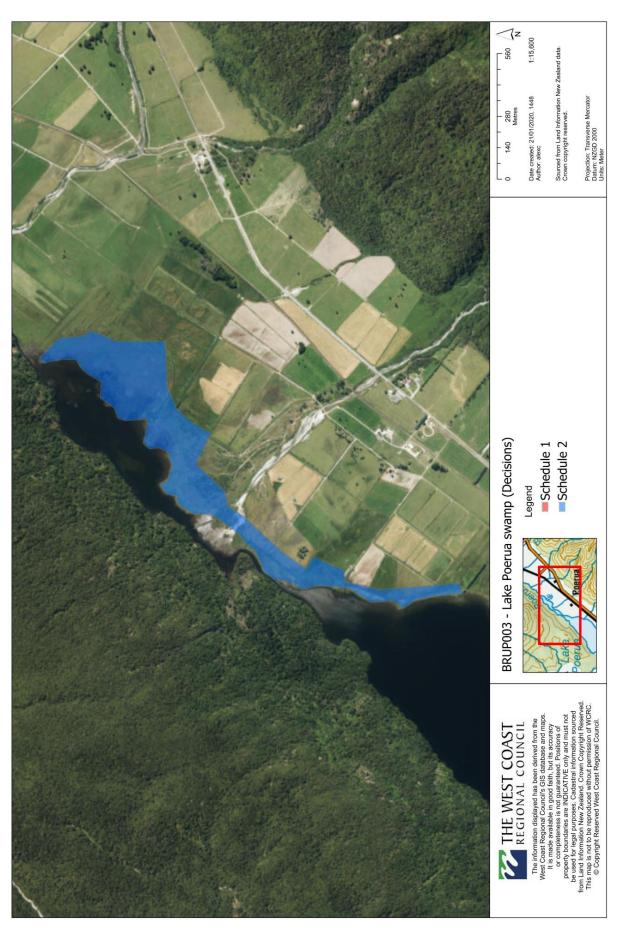
Legend Schedule 1 Schedule 2 265

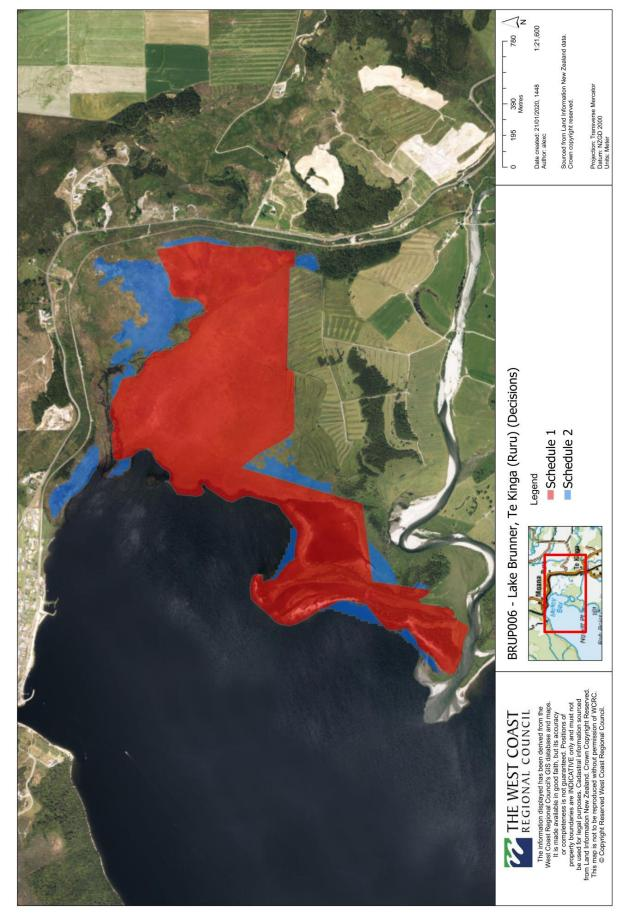
Sourced from Land Information New Zealand data. Crown copyright reserved.

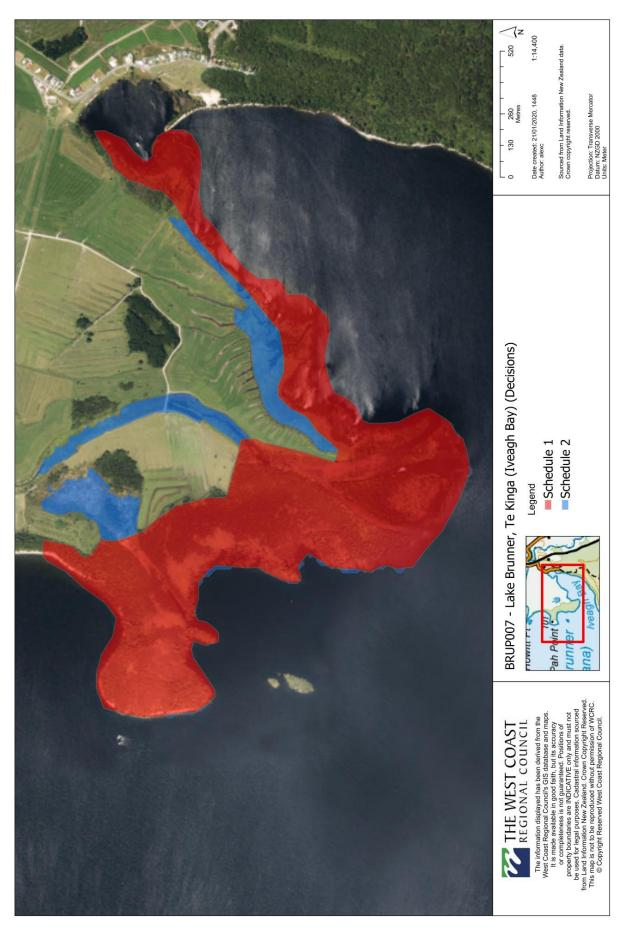


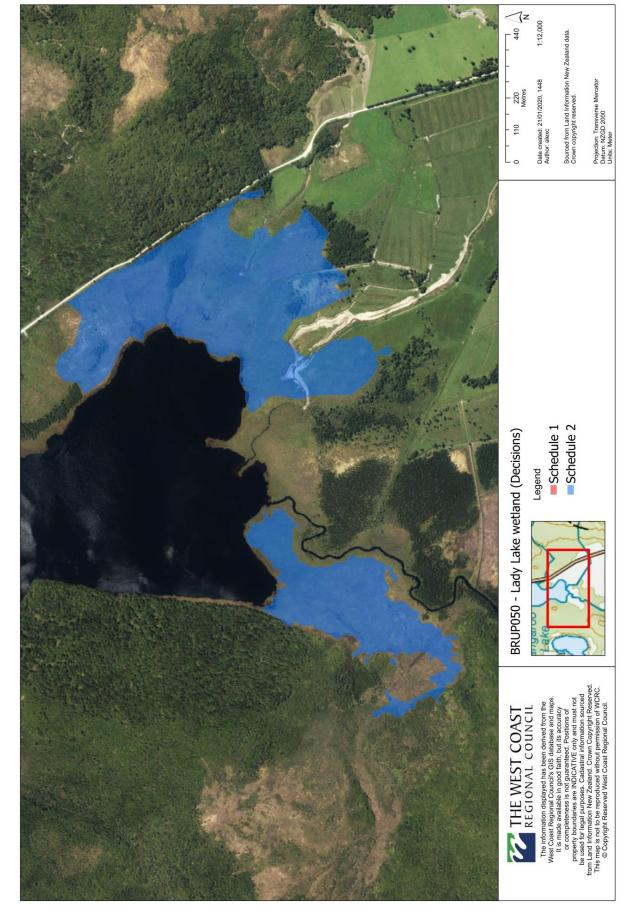


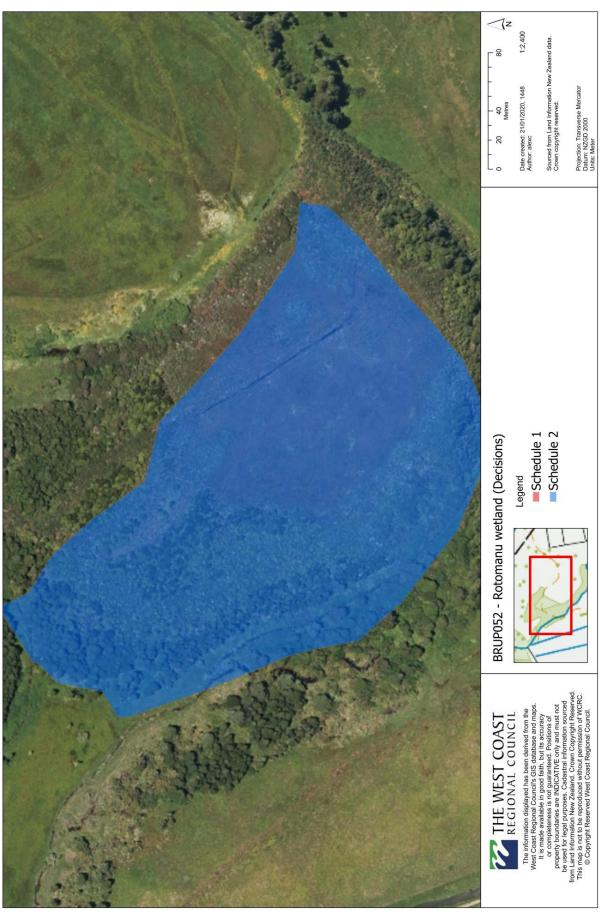


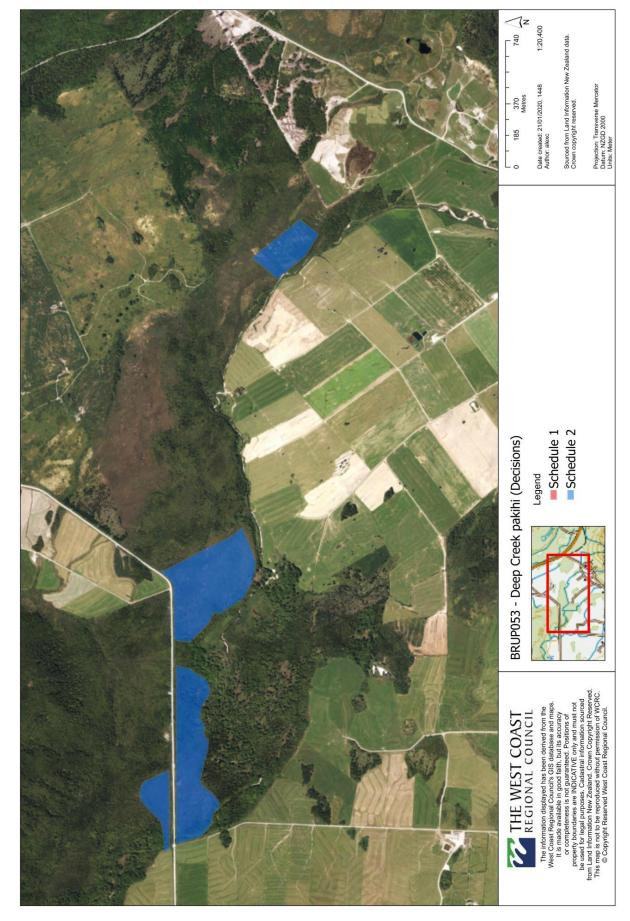


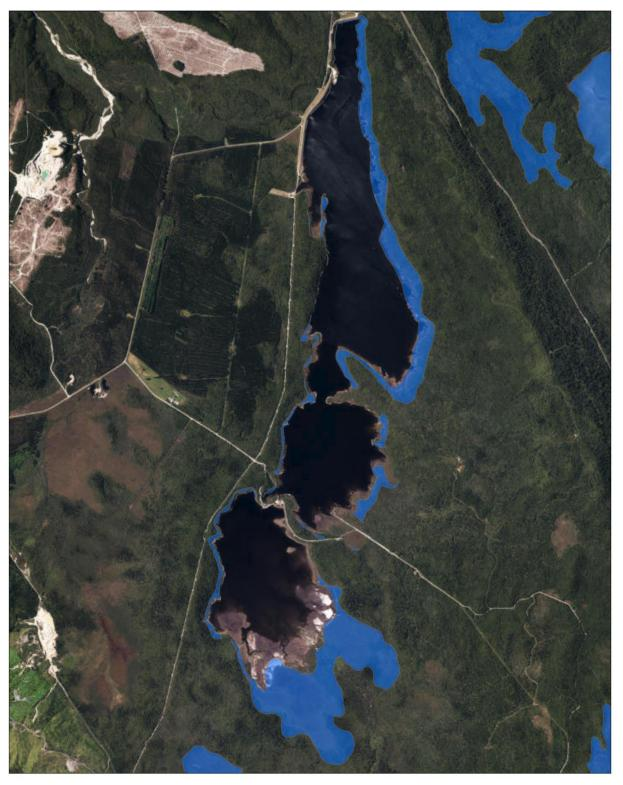

















The Information displayed has been derived from the West Coast Regional Councils (SIG database and maps. It is made available in good faith, but its accuracy or completeness is not guaranteed. Positions of property boundaries are INDICATIVE only and must not be used for legal purposes. Cadastra Information sourced m Land Information New Zealand. Crown Copyright Reserved, is map is not to be reproduced without permission of WCRC. HOKP005 - Kapitea Reservoir and Associated Wetlands (Decisions)



Schedule 1
Schedule 2



Projection: Transverse Mercator Datum: NZGD 2000 Units: Meter




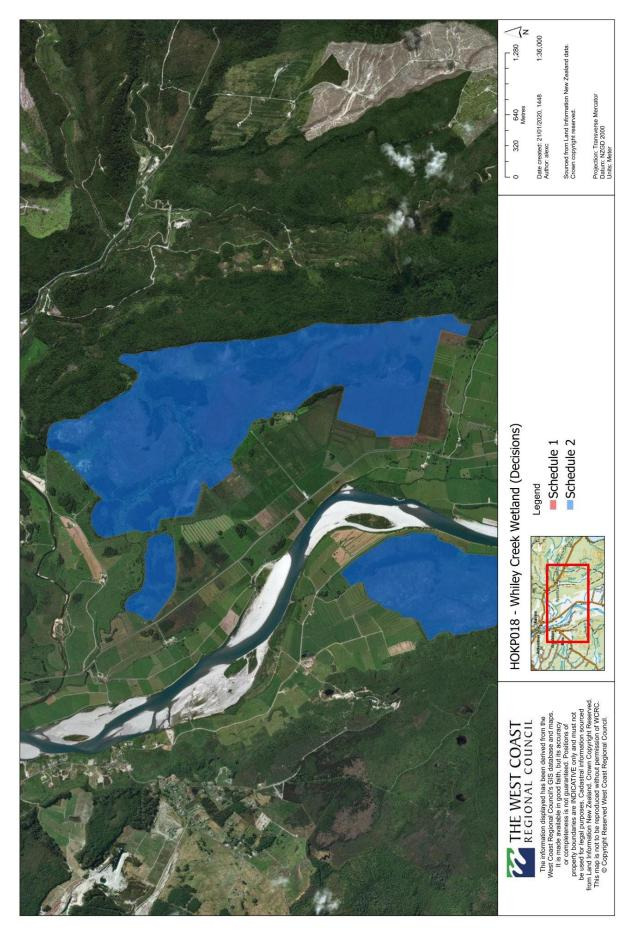
The information displayed has been derived from the West Coast Regional Council's GIS database and maps, it is made available in good faith, but its accuracy or completeness is not guaranteed. Positions of properly boundaries are INDICATIVE only and must not properly boundaries are INDICATIVE only and must not properly boundaries are INDICATIVE only and must not be used for legal purposes. Cadastral information sourced of the property of the property of the property of the property of Work Copyright Reserved West Coast Regional Council.

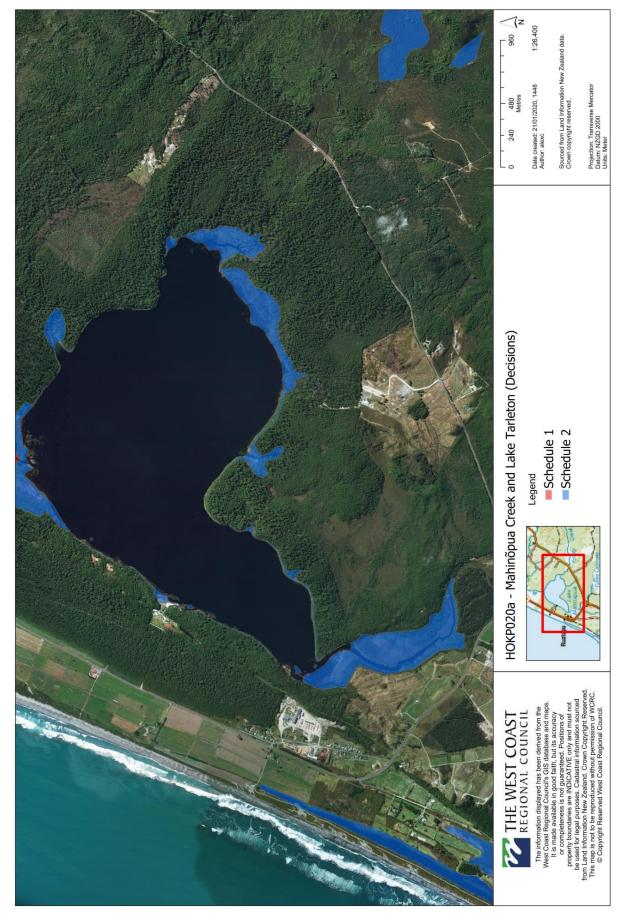
HOKP009 & HOKP064 - Totara Lagoon (Decisions)

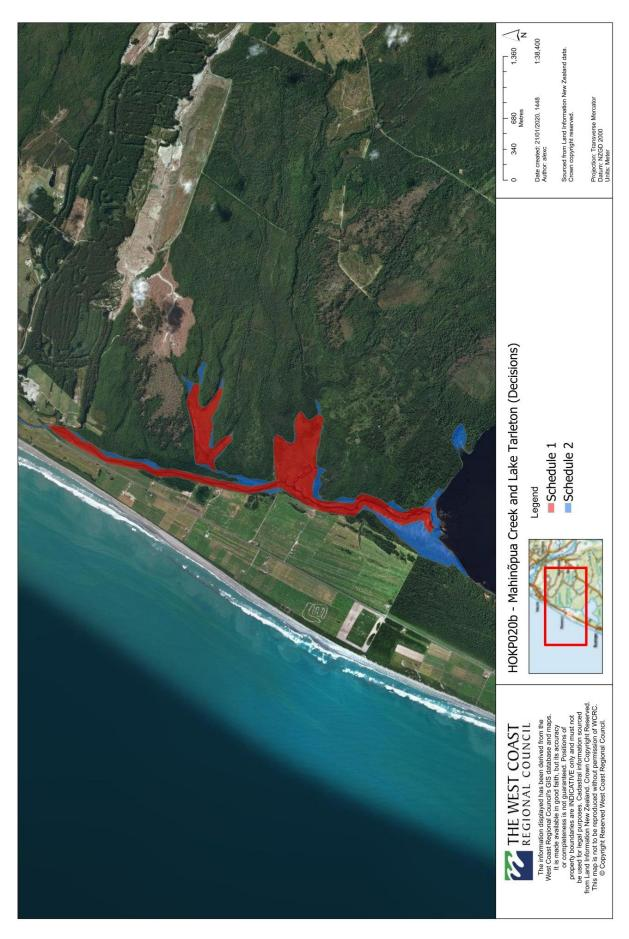


Schedule 1
Schedule 2

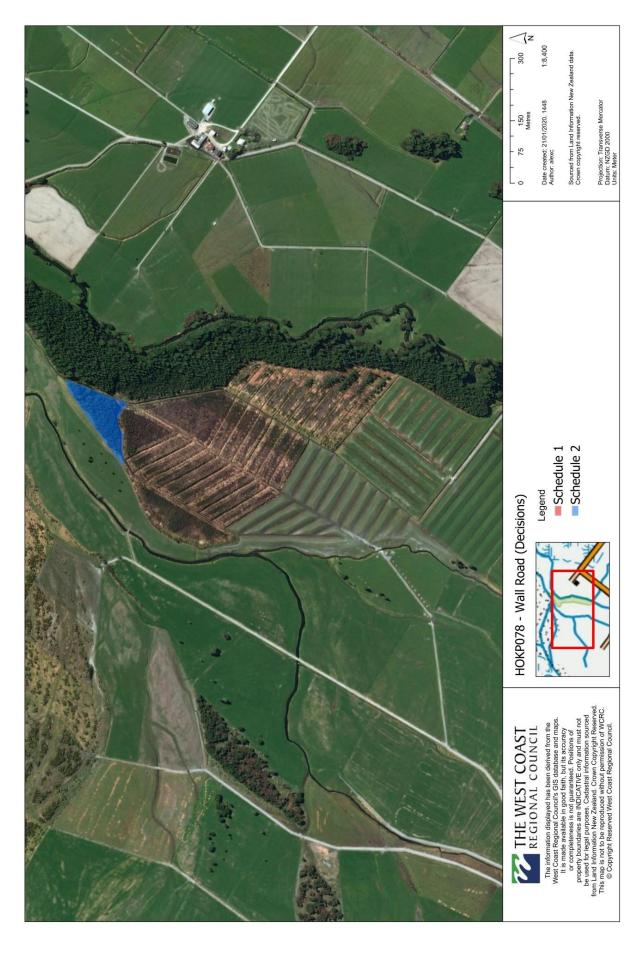


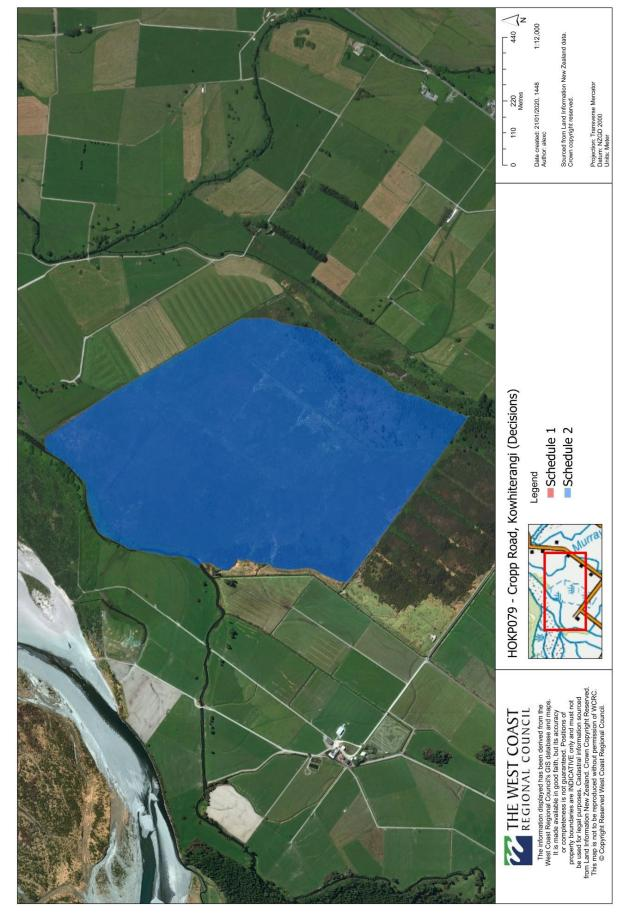


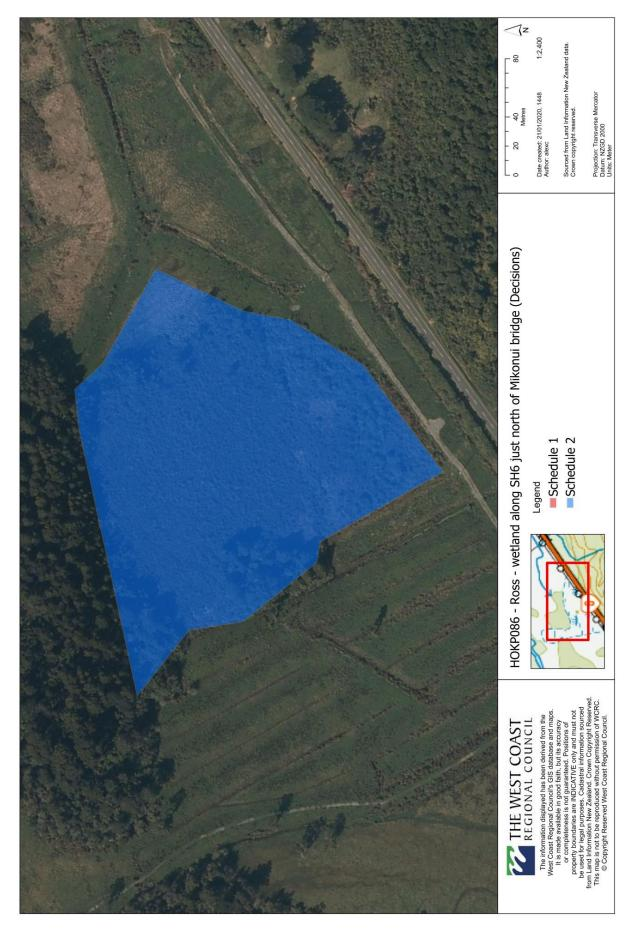





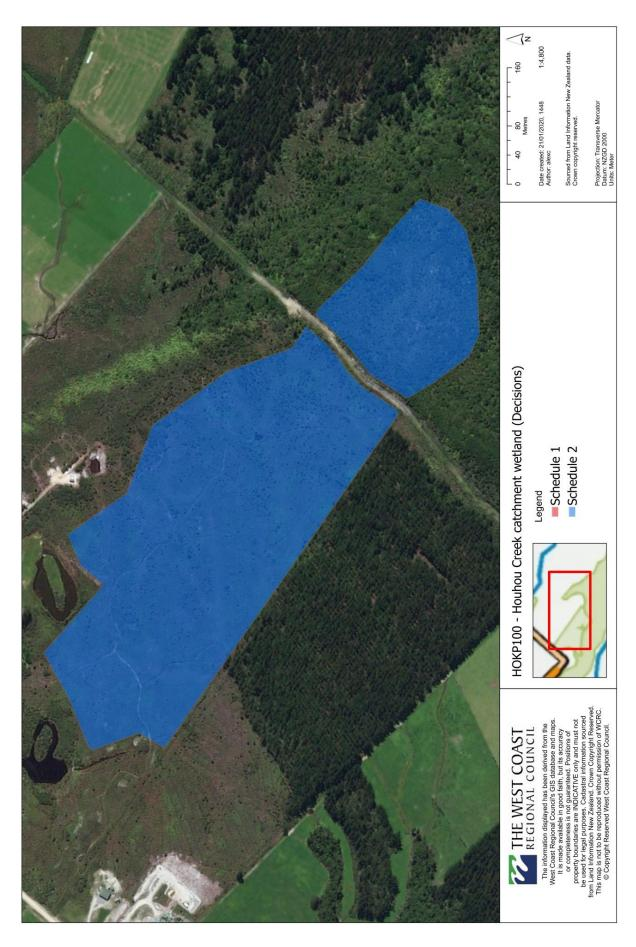




















HOKP104 - Kapitea Creek (Decisions)



Legend Schedule 1 Schedule 2 0 95 190 Metres Date created: 17/02/2020, 1428 Author: alexc 1:10,500 Sourced from Land Information New Zealand data. Crown copyright reserved.

Projection: Transverse Mercator Datum: NZGD 2000 Units: Meter

THE WEST COAST REGIONAL COUNCIL

HOKP107 - Serpentine and Acre Creek Wetland (Decisions)

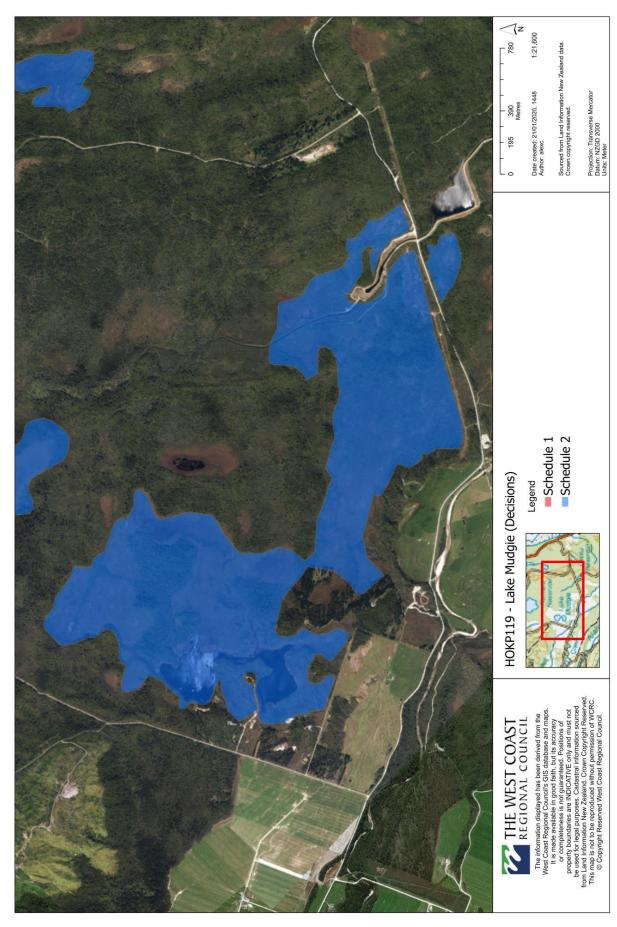


Legend

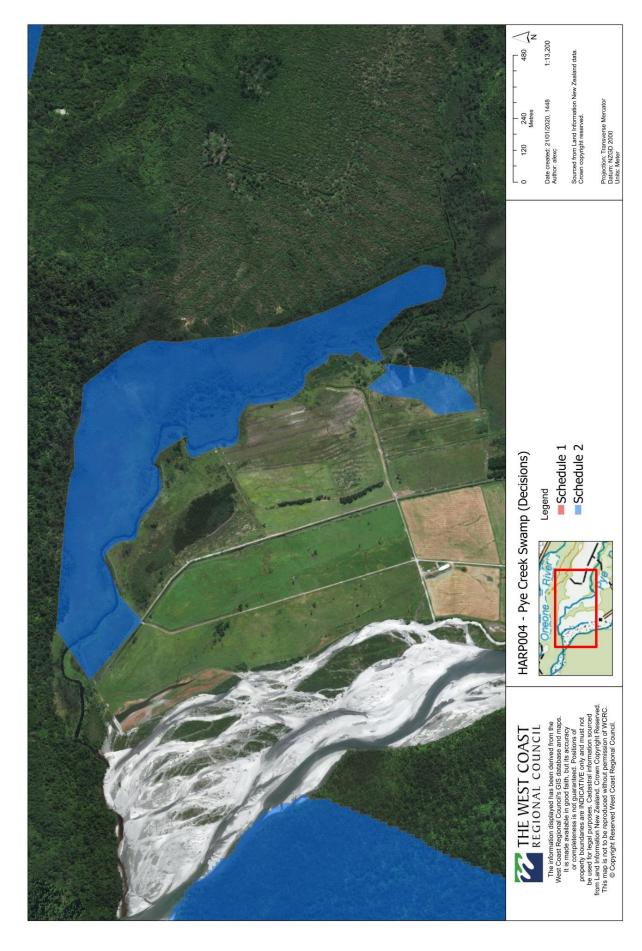


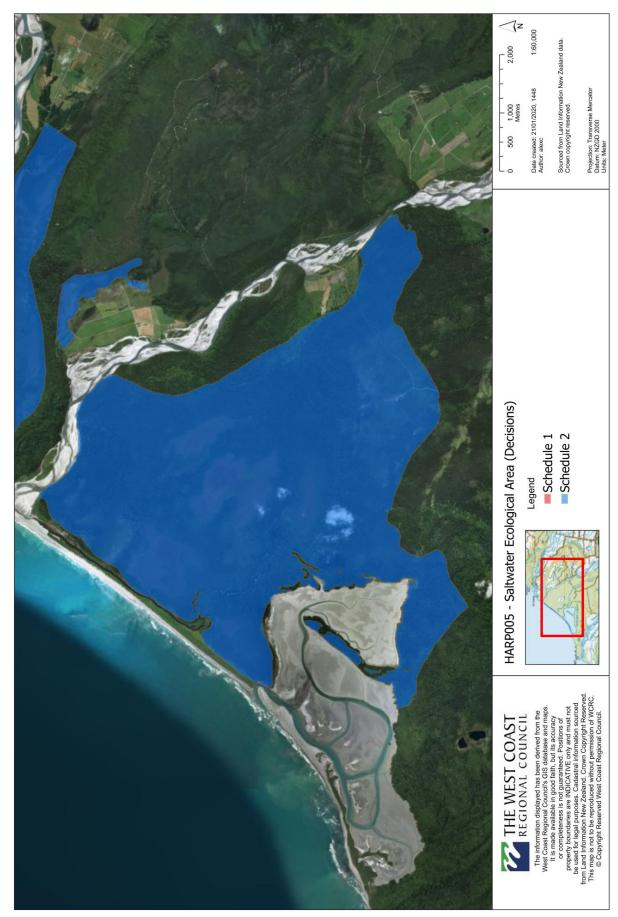
0 187.5 375 Metres Date created: 17/02/2020, 1428 Author: alexc 1:20,500 Sourced from Land Information New Zealand data. Crown copyright reserved.

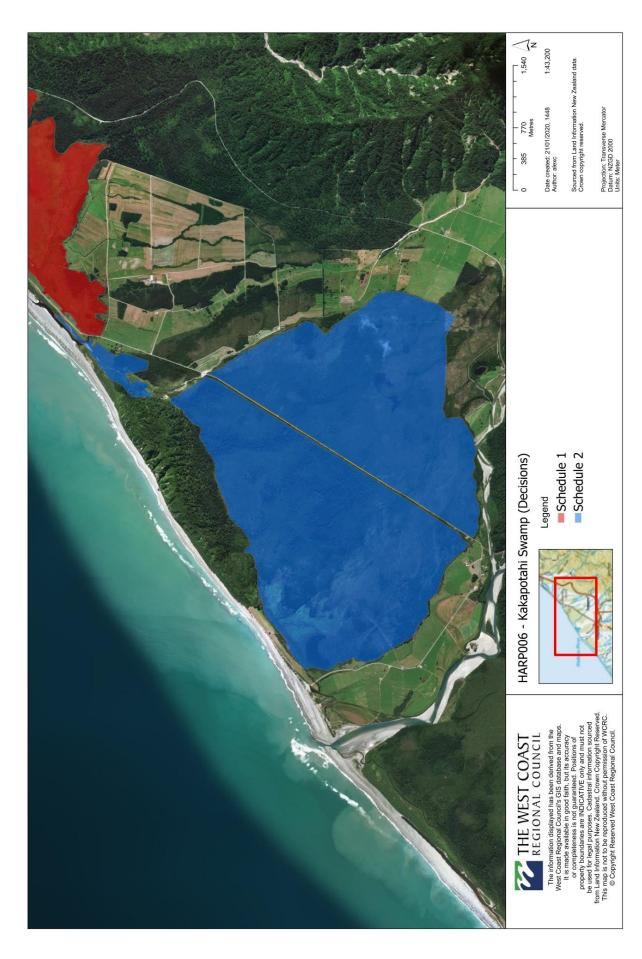
Projection: Transverse Mercator Datum: NZGD 2000 Units: Meter

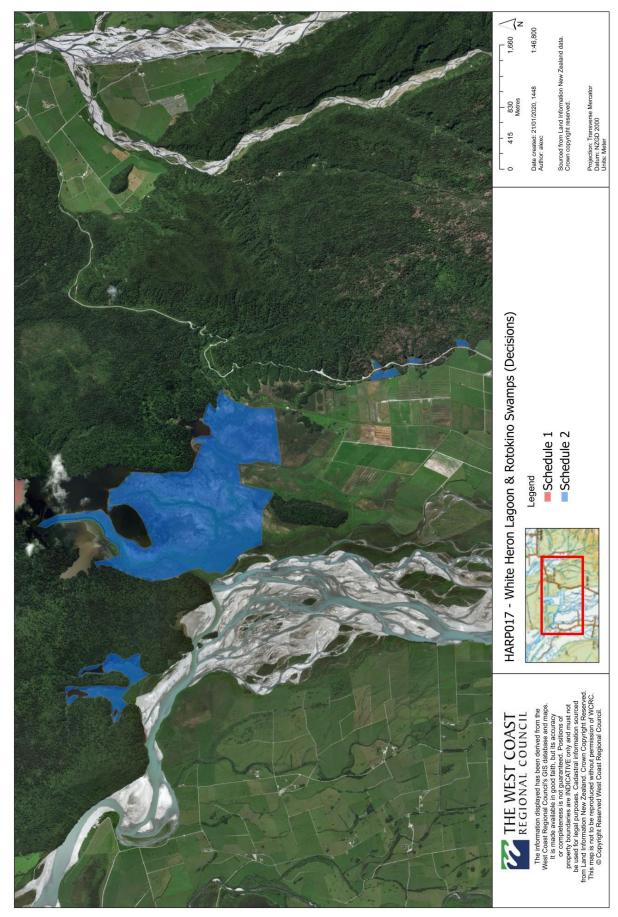


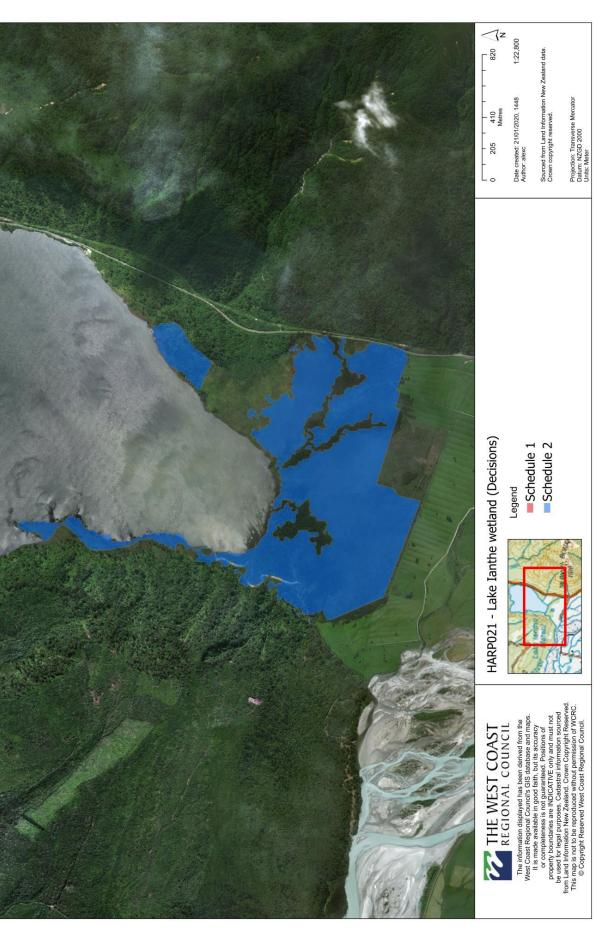


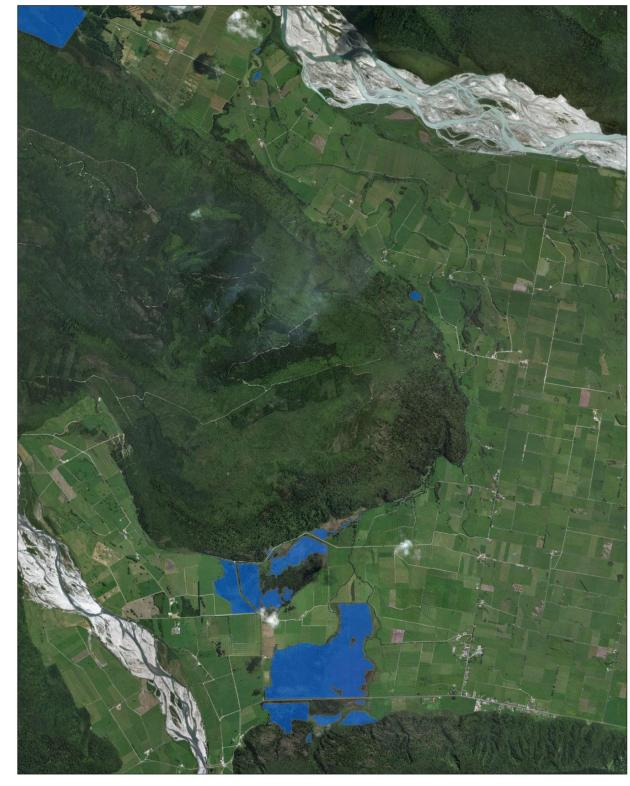














The Information displayed has been derived from the West Coast Regional Council's GIS database and maps. It is made available in good faith, but its accuracy or completeness is not guaranteed. Positions of property boundaries are INDICATIVE only and must not be used for legal purposes. Coadstrail Information sourced from Land Information New Zealand. Crown Copyright Reserved This map is not to be reproduced without permission of WCR © Copyright Reserved West Coast Regional Council.

HARP023 - La Fontaine Stream (Decisions)



Legend
Schedule 1

Schedule 2

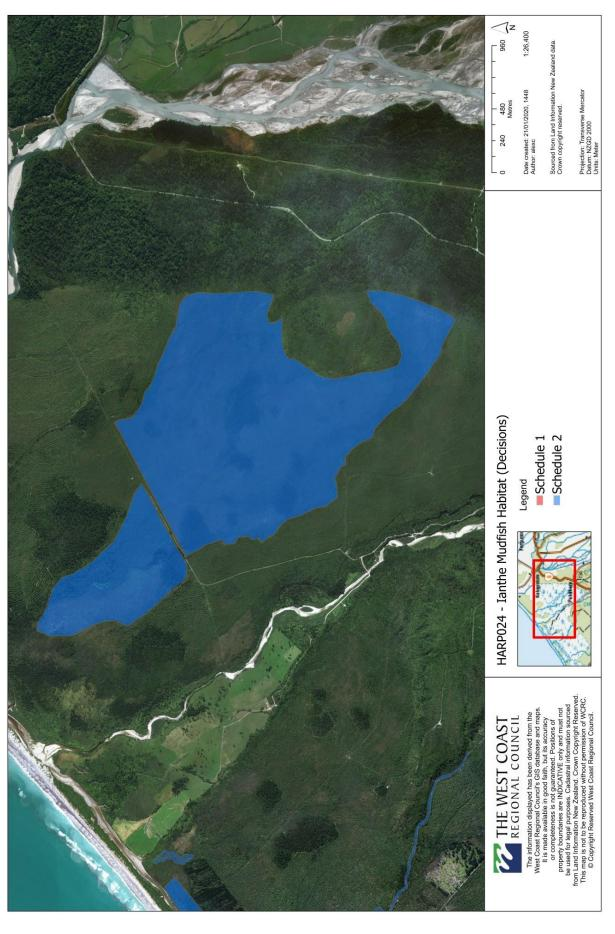
0 460 920 1,840 N


Date created: 24/01/2020, 1553 1:51,534

Author: alexc

Sourced from Land Information New Zealand data.

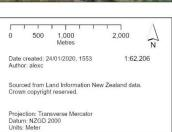
Crown copyright reserved.

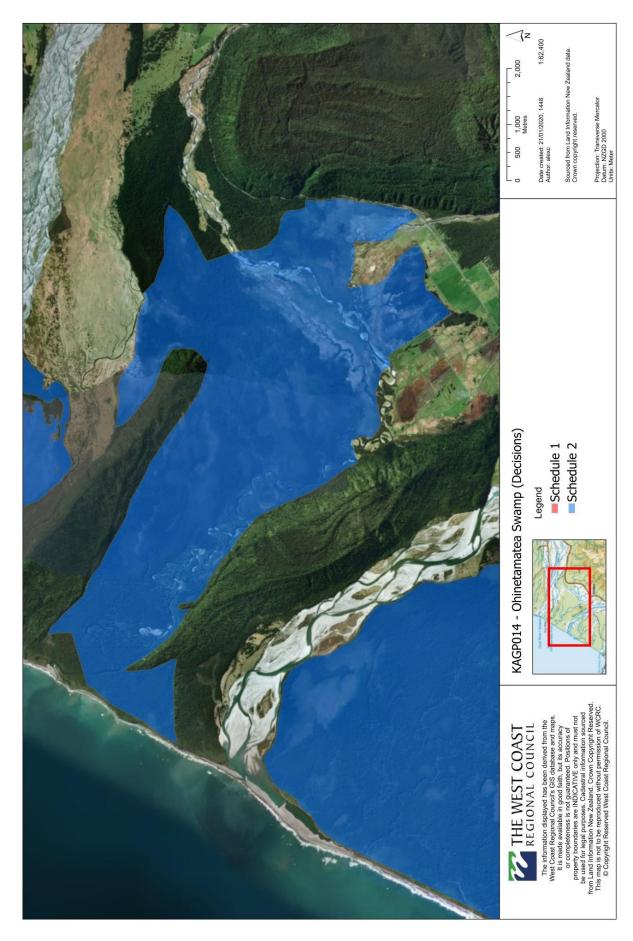


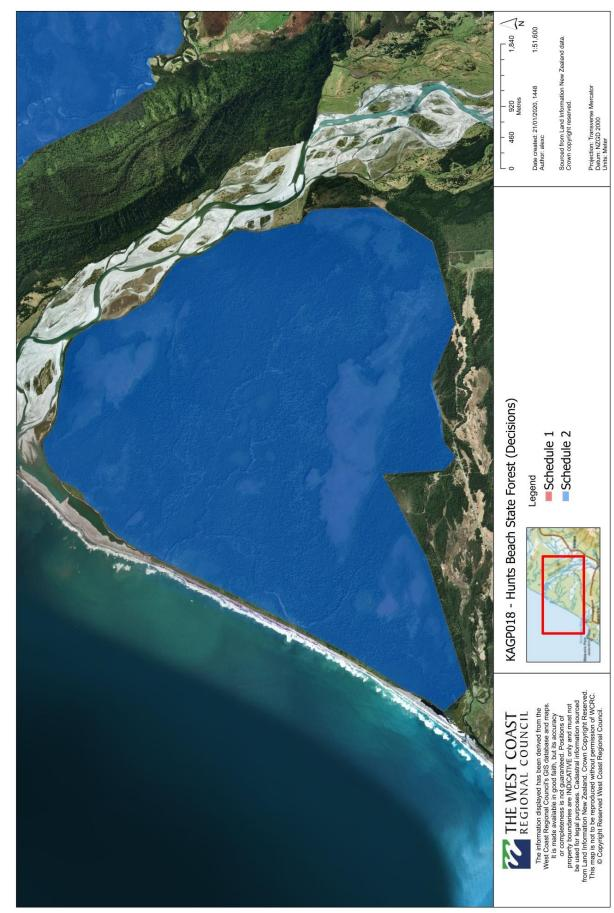


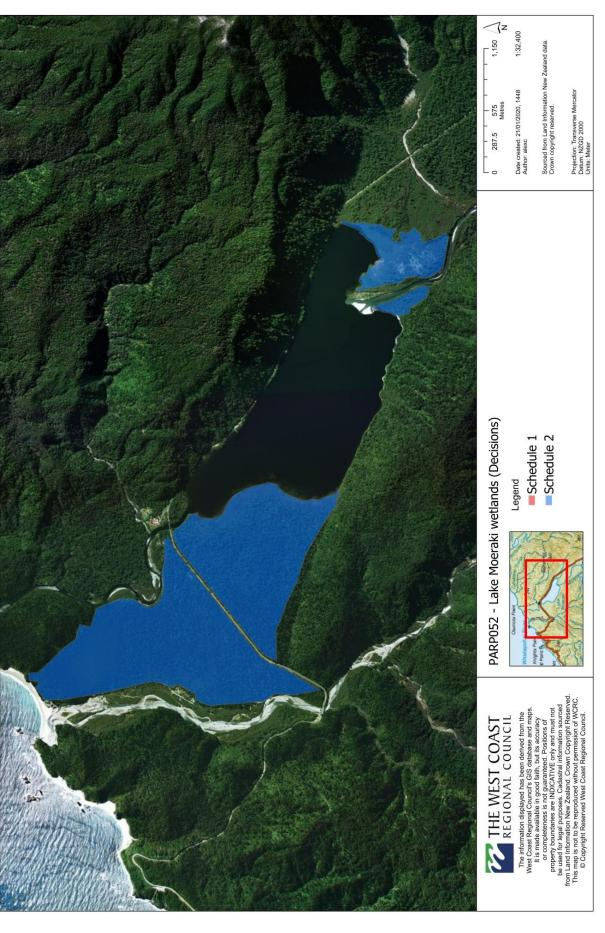




















Schedule 1
Schedule 2

0 155 310 620 N

Date created: 17/02/2020, 1428 1:17,000

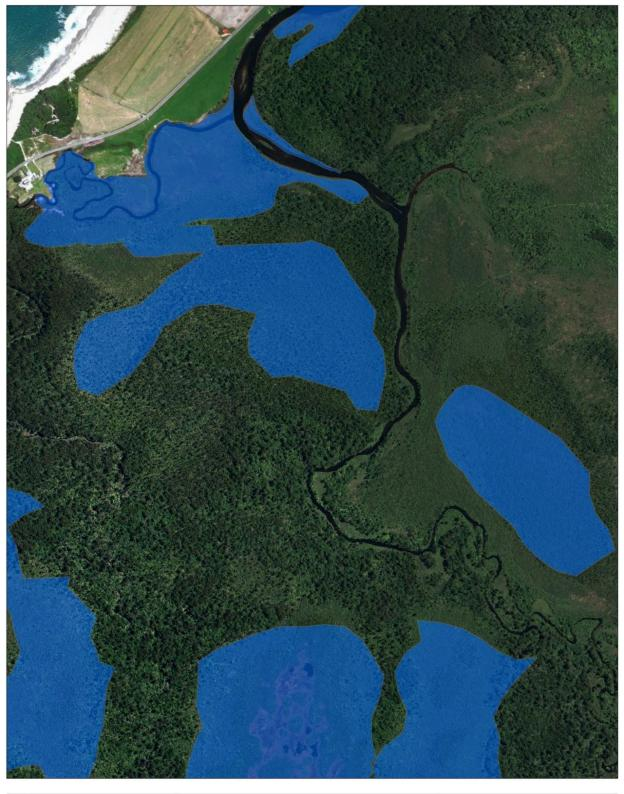
Author: alesc

Sourced from Land Information New Zealand data.

Crown copyright reserved.

Projection: Transverse Mercator
Datum: N2/09/2000
Units: Meter







The information displayed has been derived from the West Coast Regional Council's GIS database and maps. It is made available in good faith, but it is accuracy or completeness is not guaranteed. Positions of property boundaries are inNOIATIVE only and must not be used for legal purposes. Cadastral information source from Land Information New Zealand. Crown Copyright Reserved without permission of WGRC. © Copyright Reserved west Coast Regional Council.

HAAP012 - Turnbull Waiatoto (Decisions)



Schedule 1
Schedule 2

0 110 220 440 N
Metres 440
N
Dale created: 24/01/2020, 1553 1:12,000
Author: alexc
Sourced from Land Information New Zealand data.
Crown copyright reserved.

Projection: Transverse Mercato Datum: NZGD 2000 Units: Meter







HAAP012 - Turnbull Waiatoto 4 (Decisions)



Schedule 1 Schedule 2

0 62.5 125 Metres Date created: 24/01/2020, 1553 Author: alexc 1:7,000 Projection: Transverse Mercator Datum: NZGD 2000 Units: Meter



